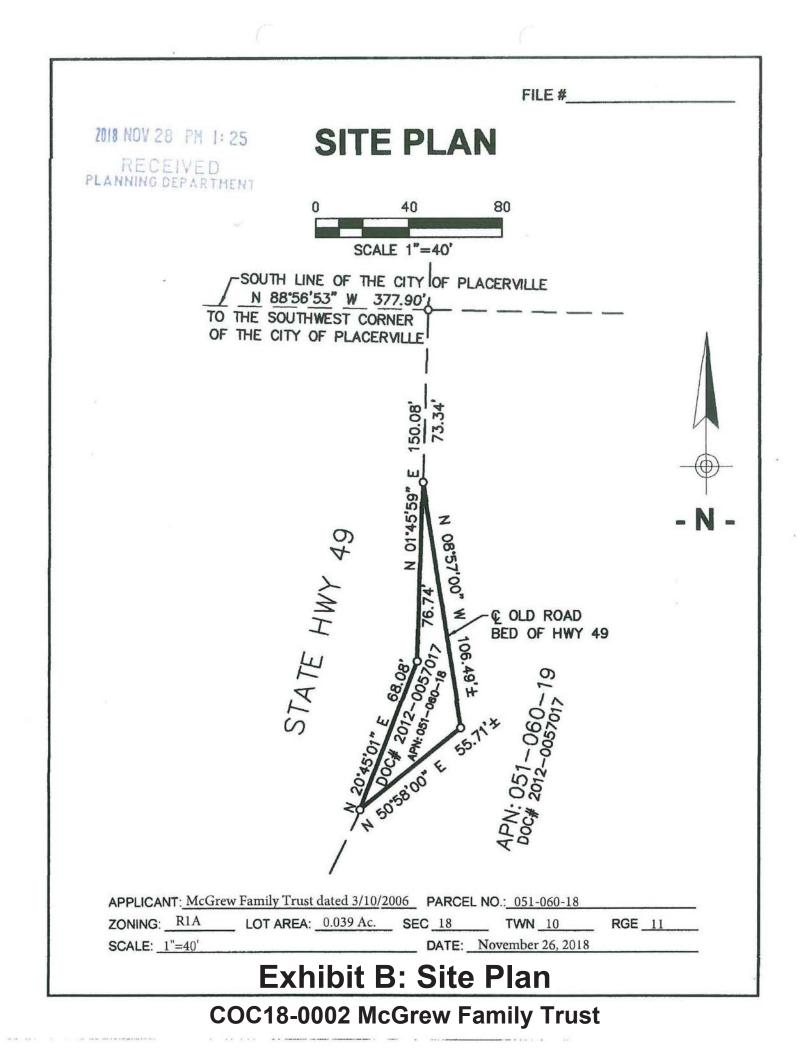


Exhibit A Location Map COC18-0002 McGrew Family Trust

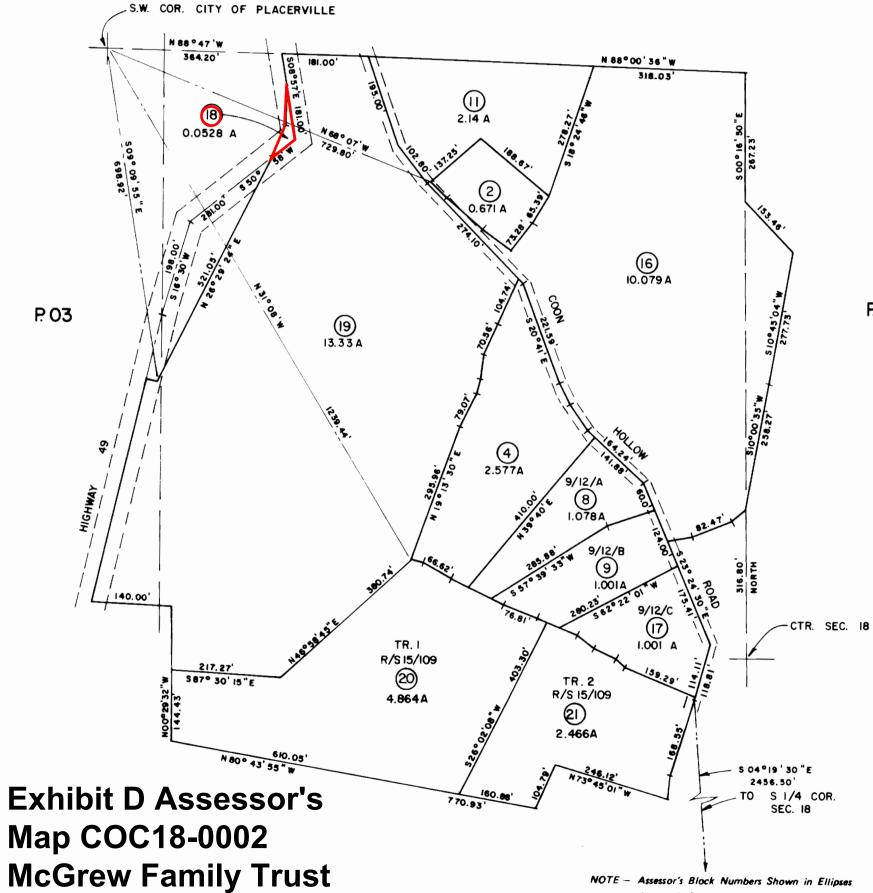


- <u>C</u> a	RECORDING REQUESTED BY DEPARTMENT OF TRANSPORTATION When Recorded Mail to P. O. Box 911 Marysville, California OCUMENTARY TRANSFER TAX <u>\$ Mone</u> hif. Dept. of Transportation By computed on full value of proper		
- <u>C</u> a	DEPARTMENT OF TRANSPORTATION When Recorded Mail to P. O. Box 911 Marysville, California OCUMENTARY TRANSFER TAX <u>5 Mone</u> hif. Dept. of Transportation By	RECEIVED PLANNING DEPARTMENT. ELDERAND COUNTY-CALIF RECORD RECORD RECORD BY INTER-COUNTY TITLE CO. SEP 4 3 39 PN 1975 JAMES W. SWEENEY HOM COUNTY RECORDER	
- <u>C</u> a	DEPARTMENT OF TRANSPORTATION When Recorded Mail to P. O. Box 911 Marysville, California OCUMENTARY TRANSFER TAX <u>5 Mone</u> hif. Dept. of Transportation By	RECEIVED PLANNING DEPARTMENT. ELDERAND COUNTY-CALIF RECORD RECORD RECORD BY INTER-COUNTY TITLE CO. SEP 4 3 39 PN 1975 JAMES W. SWEENEY HOM COUNTY RECORDER	
- <u>C</u> a	DEPARTMENT OF TRANSPORTATION When Recorded Mail to P. O. Box 911 Marysville, California OCUMENTARY TRANSFER TAX <u>5 Mone</u> hif. Dept. of Transportation By	PLANNING DEPARTMETER DFFICIAL RECORDS ELDBRADD COUNTY-CALIF RECORD REQUESTED BY INTER-COUNTY TITLE CO. SEP 4 3 39 PM 1975 JAMES W. SWEENEY H ^{DO} COUNTY RECORDER MMELTINE FOR RECORDER'S USE	
- <u>C</u> a	DEPARTMENT OF TRANSPORTATION When Recorded Mail to P. O. Box 911 Marysville, California OCUMENTARY TRANSFER TAX <u>5 Mone</u> hif. Dept. of Transportation By	PLANNING DEPARTMETER DFFICIAL RECORDS ELDBRADD COUNTY-CALIF RECORD REQUESTED BY INTER-COUNTY TITLE CO. SEP 4 3 39 PM 1975 JAMES W. SWEENEY H ^{DO} COUNTY RECORDER MMELTINE FOR RECORDER'S USE	
- <u>Ca</u>	DEPARTMENT OF TRANSPORTATION When Recorded Mail to P. O. Box 911 Marysville, California OCUMENTARY TRANSFER TAX <u>5 Mone</u> hif. Dept. of Transportation By	INTER-COUNTY TITLE CO. SEP 4 3 39 PH 1975 JAMES W. SWEENEY H COUNTY RECORDER H COUNTY RECORDER	
- <u>Ca</u>	DEPARTMENT OF TRANSPORTATION When Recorded Mail to P. O. Box 911 Marysville, California OCUMENTARY TRANSFER TAX <u>5 Mone</u> hif. Dept. of Transportation By	INTER-COUNTY TITLE CO. SEP 4 3 39 PH 1975 JAMES W. SWEENEY H COUNTY RECORDER H COUNTY RECORDER	
- <u>C</u> a	DEPARTMENT OF TRANSPORTATION When Recorded Mail to P. O. Box 911 Marysville, California OCUMENTARY TRANSFER TAX <u>5 Mone</u> hif. Dept. of Transportation By	INTER-COUNTY TITLE CO. SEP 4 3 39 PH 1975 JAMES W. SWEENEY H COUNTY RECORDER H COUNTY RECORDER	
- <u>Ca</u>	DEPARTMENT OF TRANSPORTATION When Recorded Mail to P. O. Box 911 Marysville, California OCUMENTARY TRANSFER TAX <u>5 Mone</u> hif. Dept. of Transportation By	INTER-COUNTY TITLE CO. SEP 4 3 39 PH 1975 JAMES W. SWEENEY H COUNTY RECORDER H COUNTY RECORDER	
- <u>C</u> a	DEPARTMENT OF TRANSPORTATION When Recorded Mail to P. O. Box 911 Marysville, California OCUMENTARY TRANSFER TAX <u>5 Mone</u> hif. Dept. of Transportation By	INTER-COUNTY TITLE CO. SEP 4 3 39 PH 1975 JAMES W. SWEENEY H COUNTY RECORDER H COUNTY RECORDER	
- <u>Ca</u>	DEPARTMENT OF TRANSPORTATION When Recorded Mail to P. O. Box 911 Marysville, California OCUMENTARY TRANSFER TAX <u>5 Mone</u> hif. Dept. of Transportation By	INTER-COUNTY TITLE CO. SEP 4 3 39 PH 1975 JAMES W. SWEENEY H COUNTY RECORDER H COUNTY RECORDER	
- <u>C</u> a	When Recorded Mail to P. O. Box 911 Marysville, California CUMENTARY TRANSFER TAX <u>\$ Mone</u> alif. Dept. of Transportation By	INTER-COUNTY TITLE CO. SEP 4 3 39 PH 1975 JAMES W. SWEENEY H COUNTY RECORDER H COUNTY RECORDER	
- <u>C</u> a	P. O. Box 911 Marysville, California OCUMENTARY TRANSFER TAX <u>\$ Mone</u> hif. Dept. of Transportation By	SEP 4 3 39 PM 1975 JAMES W. SWEENEY H COUNTY RECORDER M. COUNTY RECORDER	
- <u>C</u> a	CUMENTARY TRANSFER TAX % Mone lif. Dept. of Transportation By	The space above this line for recorder's use	
- <u>Ca</u>	lif. Dept. of Transportation by		
- <u>C</u> a	lif. Dept. of Transportation by		
	ANII WAINS OF BRODEL		15
		DISTRICT COUNTY ROUTE POST MILE NUMBER	
	DIRECTOR'S DEED	03 ED 49 13.8 DK-025647-01-01 (025648-01-01)	
	AUG 1975	Transportation formerly	
	The STATE OF CALIFORNIA, actin John P. Simpson	g by and through its Director of Categories , does hereby grant to	
		•	
		unincorporated area,	
	all that real property in the County of <u>K1</u> Dorado	, State of California, described as:	5 A.
	That portion of the	Northwest 1/4 of Section 18, T.10 N., Westerly from the Easterly line of existing Testerly from the line described as follows:	
	State HIGHWAY HOULE 79 GIA	G Babborray ==	
	BEGINNING at a poin limits of Placerville and Highway Route 49, said po	t being the intersection of the South City the Easterly line of said existing State int being distant S. 88° 56' 53" E., -inch by eight-inch granite monument marking he City of Placerville; THENCE from said	
	377.90 feet from an eight the Southwest corner of t	-inch by eight-inch granite monument marking he City of Flacerville; THENCE from said 45' 01" W. 150.08 feet; thence S.SE \$5'00"W. 29' 24" W, 521.05 feet to a point in said	
	72.03 feet; thence S. 26° Easterly line.	29' 24" W, 521.05 feet to a point in Baid	247
	Exhibit C: I	Property Description	67
		02 McGrew Family Trust	
		-	
	MAIL TAX STATEMENTS TO: John P. Sin 3360 Coon F	JOTTOM YORY	
	Placerville	e, California 95667	
	FORM HR/W-353 (REV. 8-71)		

EL DORADO COUNTY Subject to restrictions, reservations, and easements of record. This conveyance is executed pursuant to the authority vested in the Director of Transportation by law and, in particular, by the Streets and Highways Code. angust 1925 day of. STATE OF CALIFORNIA DEPARTMENT OF TRANSPORTATION مريدة المراجع المواقع . مريدة المراجع المواقع الم APPROVED AS TO FORM AND PROCEDURE Sidney McCausland DIRECTOR OF TRANSPO dugane Sersien DEPARTMENT OF TRANSPORTATION STATE OF CALIFORNIA COUNTY OF SACRAMENTO On this 25¹¹ day of <u>Uugust</u>, in the year 19²⁵, before me, <u>J. L. KROEGEK</u> a Notary Public in and for the State of California, residing therein, duly commissioned and sworn, personally appeared <u>Edwin W. Thomas</u> known in me to be the appeared <u>Edwin W.</u> Thomas a Comornia, restong therein, duly commissioned and sworn, personally subscribed to the within instrument as the Attorney in Fact of <u>Sidney MoGaustance</u> Director of Transportation of the State of California, and known to me to be the person whose mame is instrument on behalf of the State of California, and he acknowledged to me that he subscribed the name of <u>Sidney McCaustance</u> as Director of Transportation, and his own name as Attorney in Fact, and that the State of California executed the same. WITNESS my hand and official seal. J. L. KROEGER HOTARY PUBLIC - CALIFOR SACRAMENTO COUNTY alon Espina April 17, 19, THIS IS TO CERTIFY That the California Highnio, CA. 95814 way Commission has authorized the Director of way Commission has automated and Transportation to execute the foregoing deed at 20 th its meeting regularly called and held on the day of August 19.75 to the City of Sacramento Dated thi21st Abudi A o ich au HAROLD A. HICHARD Assistant Secretary of the California Highway Constants Buc 232 END OF DOCUMENT







Assessor's Parcel Numbers Shown in Circles

Tax Area Code

51:06



P:07

Assessor's Map Bk. 51 - Pg. 06 County of El Dorado, California

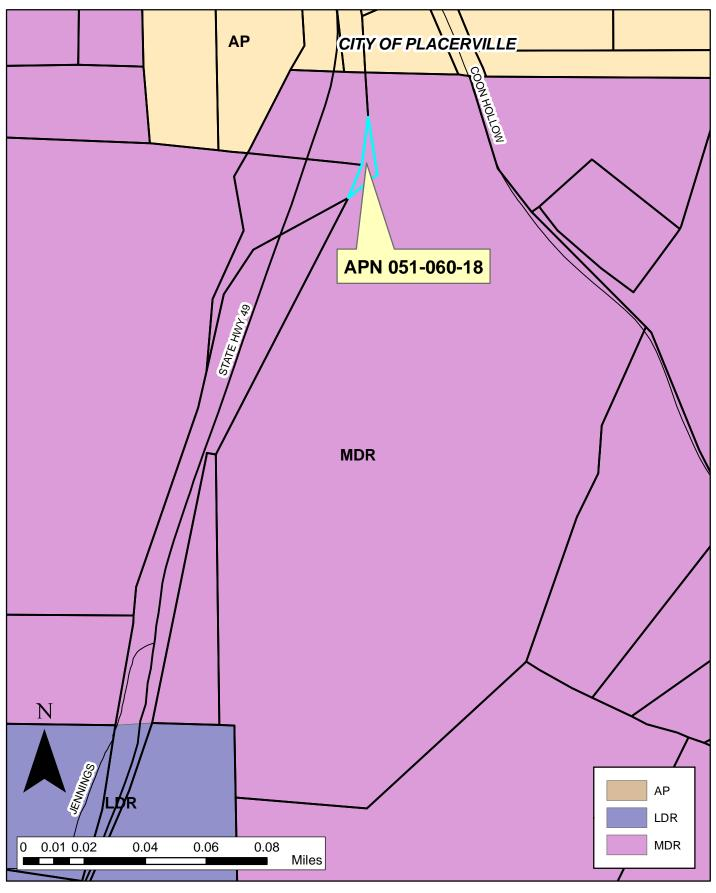


Exhibit E General Plan COC18-0002 McGrew Family Trust

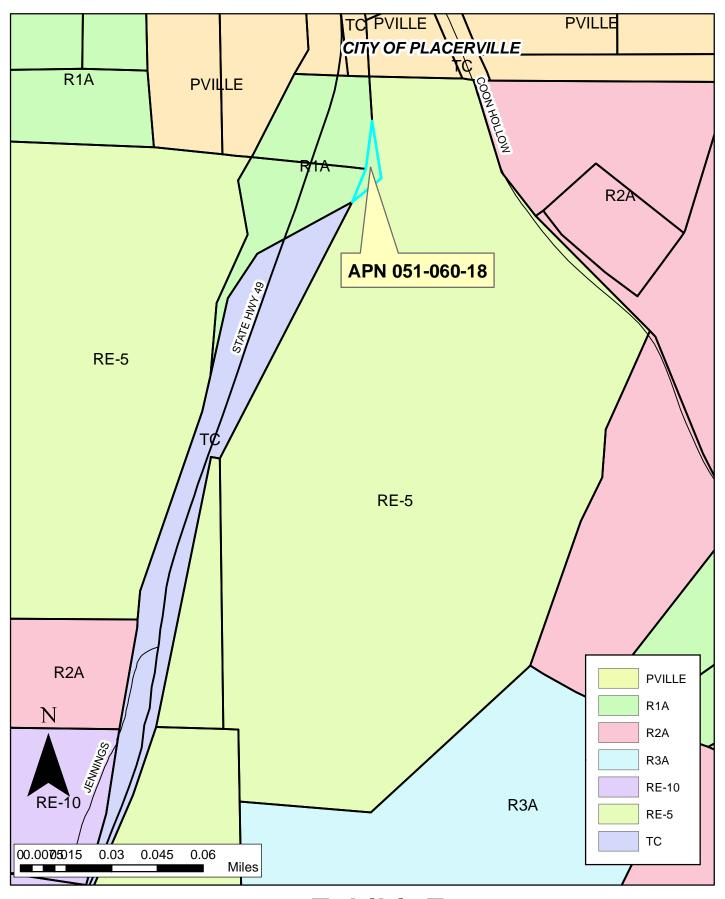


Exhibit F Zone Districts COC18-0002 McGrew Family Trust

OFFICE OF THE COUNTY COUNSEL EL DORADO COUNTY INTER-OFFICE MEMO

513

то:	Dan Russell, Surveyor, Attention: Steve Prescott 2.
FROM:	Rudy Limon, Principal Legal Analyst
DATE:	June 15, 1999
RE:	Application for Certificates of Compliance CC 98-97, 98, 99

You have asked for a recommendation regarding an application for the above-referenced certificates of compliance. Such applications are for (a) APN 051-060-19, (b) a portion of APN 051-060-18 consisting of a parcel consisting of 197 acres situated adjacent to the southwest corner of APN 051-060-19 and, (c) a portion of a APN 051-060-18 consisting of a parcel consisting of 2178 square feet close to adjacent to the northwest corner of APN 051-060-18.

With respect to items (1) and (2) above, documents furnished by you to this office indicate that each of the parcels involved was created prior to March 4, 1972 and are therefore entitled to unconditional certificates of compliance.

With respect to the 2178 square foot parcel, it is our view that that parcel is entitled to a conditional certificate of compliance.

You have advised us that that parcel, in all probability, was created by mutually exchanged deeds between the State of California and John Simpson apparently in connection with a road alignment of Highway 49. The deed from the State to John Simpson was recorded on September 4, 1975 which is thus the date of creation of that parcel.

Government Code §66412 which treats lot line adjustments is not applicable to this fact situation since that section was not added to the Code until 1977 which is subsequent to the date of creation of the parcel.

Similarly, Government Code §66428 which generally exempts conveyances to and from public entities from parcel map requirements is not applicable. The language exempting conveyances from a public entity was not added to the Code until 1977. It is therefore our view that the parcel under discussion was not exempted from statutues relating to subdivisions of land. It was therefore created as a result of an unlawful division of land, and is thereby entitled to a conditional certificate of compliance since the parcel was created subsequent to March 4, 1972.

Exhibit G: Letter COC18-0002 McGrew Family Trust

51-060-18

RL/ljb

POR. SEC. 18., T.ION., R.IIE., M.D.M.



Assessor's Parcel Numbers Shown in Circles

51:06 Tax Area Code 1 200' Asaessor's Map Bk. 51 - Pg. 06 County of El Dorado, California